# **DEVELOPMENT MANAGEMENT COMMITTEE 22<sup>ND</sup> JANUARY 2024**

Case No: 23/01927/FUL

Proposal: CHANGE OF USE OF THE FORMER POST OFFICE

(USE CLASS E) ADJOINING 30 HIGH STREET TO FORM PART OF EXISTING RESIDENTIAL PROPERTY (USE

CLASS C3).

Location: 30 HIGH STREET WARBOYS PE28 2RH

**Applicant: MR Robert Dent** 

Grid Ref: 530584 280085

Date of Registration: 20.10.2023

Parish: WARBOYS

# **RECOMMENDATION - REFUSE**

This application is referred to the Development Management Committee (DMC) because the Officer recommendation is contrary to the Parish Council recommendation.

### 1. DESCRIPTION OF SITE AND APPLICATION

Site and Surroundings

- 1.1 The application site is located on the southern side of High Street, Warboys. The application site comprises approximately 47sqm of Class E floorspace adjoined to the residential dwelling at 30 High Street, Warboys. The site was previously used as a Post Office before the Post Office relocated elsewhere in the village. More recently the site was used as a hardware shop, after which its commercial use ceased.
- 1.2 The application site lies within Warboys Conservation Area. A Grade II Listed Building 26 High Street is located immediately to the west and a Grade II Listed War Memorial is located to the north-east. There are no other site constraints.

Proposal

1.3 The application seeks approval for the change of use of the former Post Office (use class E) adjoining 30 High Street to form part of existing residential property (use class C3).

- 1.4 Officers have scrutinised the plans and have familiarised themselves with the site and surrounding area.
- 1.5 The application is supported by the following documents;
  - Planning Statement
  - Drawings

# 2. NATIONAL GUIDANCE

- 2.1 The National Planning Policy Framework (December 2023) (NPPF 2023) sets out the three objectives economic, social and environmental of the planning system to contribute to the achievement of sustainable development. The NPPF 2023 at paragraph 10 provides as follows: 'So that sustainable development is pursued in a positive way, at the heart of the Framework is a presumption in favour of sustainable development (paragraph 11).
- 2.2 The NPPF 2023 sets out the Government's planning policies for (amongst other things):
  - delivering a sufficient supply of homes;
  - building a strong, competitive economy;
  - achieving well-designed, beautiful and safe places;
  - conserving and enhancing the natural, built and historic environment
- 2.3 Planning Practice Guidance and the National Design Guide 2021 are also relevant and material considerations.

For full details visit the government website National Guidance

### 3. PLANNING POLICIES

- 3.1 Huntingdonshire's Local Plan to 2036 (Adopted 15th May 2019)
  - LP1: Amount of Development
  - LP2: Strategy for Development
  - LP3: Green Infrastructure
  - LP4: Contributing to Infrastructure Delivery
  - LP5: Flood Risk
  - LP7: Spatial Planning Areas
  - LP11: Design Context
  - LP12: Design Implementation
  - LP14: Amenity
  - LP16: Sustainable Travel
  - LP17: Parking Provision and vehicle movement
  - LP22: Local Services and Community Facilities
  - LP34: Heritage Assets and their Settings
- 3.2 Supplementary Planning Documents (SPD) and Guidance:

- Huntingdonshire Design Guide Supplementary Planning Document (2017):
- Developer Contributions SPD (2011)
- Huntingdonshire Landscape and Townscape Assessment (2007)
- Cambridgeshire Flood and Water SPD 2017
- Huntingdonshire Tree Guidance Note 3
- Annual Monitoring Report Part 1 (Housing) 2019/2019 (October 2019)
- Annual Monitoring Report Part 2 (Non- Housing) 2018/2019 (December 2019)
- RECAP CCC Waste Management Design Guide (CCC SPD) 2012
- 3.4 The National Design Guide (2021)
  - \* C1 Understand and relate well to the site, its local and wider context
  - \* I1 Respond to existing local character and identity
  - \* I2 Well-designed, high quality and attractive
  - \* B2 Appropriate building types and forms
  - \*M3 Well-considered parking, servicing and utilities infrastructure for all users
  - \* H1 Healthy, comfortable and safe internal and external environment

For full details visit the government website Local policies

## 4. PLANNING HISTORY

- 4.1 22/02181/PIAPA Change of use from former shop sales area to reception room to form part of the exisiting residential property.
  - The Council failed to determine the application with the statutory period.
  - However, Officers subsequently advised that the dwelling and the commercial area is one planning unit because the use of the site falls within a 'Sui Generis' use. The property was previously used as a Post Office and Post Master house, with the former shop unit being reliant on the dwellinghouse for essential services. As part of a 'Sui Generis' planning unit the former Post Office would not benefit from Permitted Development rights and Class MA would not apply.
- 4.2 22/00857/FUL Change of use from former shop sales area to reception room to form part of the exisiting residential property. Withdrawn

# 5. CONSULTATIONS

- 5.1 Warboys Parish Council Support. There have been no resident objections and the building appearance remains unchanged.
- 5.2 Local Highway Authority No objection.
- 5.3 Conservation Officer No objection. There will be no external physical change to the appearance of the building therefore the contribution made to the appearance of this conservation area or the setting of the listed building will not be harmed.

# 6. REPRESENTATIONS

6.1 None received.

# 7. ASSESSMENT

- 7.1 When determining planning applications, it is necessary to establish what weight should be given to each plan's policies in order to come to a decision. The following legislation, government policy and guidance outline how this should be done.
- 7.2 As set out within the Planning and Compulsory Purchase Act 2004 (Section 38(6)) and the Town and Country Planning Act 1990 (Section 70(2)) in dealing with planning applications the Local Planning Authority shall have regard to have provisions of the development plan, so far as material to the application, and to any other material considerations. This is reiterated within paragraph 47 of the NPPF (2023). The development plan is defined in Section 38(3)(b) of the 2004 Act as "the development plan documents (taken as a whole) that have been adopted or approved in that area".
- 7.3 In Huntingdonshire the Development Plan consists of:
  - Huntingdonshire's Local Plan to 2036 (2019)
  - Cambridgeshire & Peterborough Minerals and Waste Local Plan (2021)
- 7.4 The statutory term 'material considerations' has been broadly construed to include any consideration relevant in the circumstances which bears on the use or development of the land: Cala Homes (South) Ltd v Secretary of State for Communities and Local Government & Anor [2011] EWHC 97 (Admin); [2011] 1 P. & C.R. 22, per Lindblom J. Whilst accepting that the NPPF does not change the statutory status of the Development Plan, paragraph 2 confirms that it is a material consideration and significant weight is given to this in determining applications.
- 7.5 The main issues to consider as part of this application are:
  - Principle of Development

- Design, Visual Amenity and impact on the surrounding area and heritage areas
- Highway Safety and Parking Provision

# **Principle of Development**

- 7.6 The site is located within the built up area of Warboys which is classed as a Key Service Centre under Policy LP8 of the Local Plan.
- 7.7 Policy LP8 states a proposal for development on a site which is additional to those allocated in this plan will be supported where it is located within a built-up area of a Key Service Centre.
- 7.8 The application seeks approval for the change of use of the former Post Office (use class E) adjoining 30 High Street to form part of existing residential property (use class C3).
- 7.8 Policy LP22 (Local Service and Community Facility) is the most relevant policy here.
- 7.9 Policy LP22 states outlines how local services and community facilities include, but are not limited to, shops, public houses, places of worship, cemeteries, health centres, libraries, fuel filling stations and public halls.
- 7.10 Policy LP22 (Local Services and Community Facilities) states: Where permitted development rights do not apply a proposal which involves the loss of a local service or community facility will only be supported where:
  - d. an equivalent service or community facility will be provided in a location with an equal or better level of accessibility for the community it is intended to serve; or
  - e. it demonstrates that there is no reasonable prospect of that service or facility being retained or restored because either:
  - i. there is insufficient community support for its continuation; or
  - ii. reasonable steps have been taken to effectively market the property for its current use without success.

A proposal will not be supported where the proposed loss is within a Key Service Centre and it would undermine the settlement's role in provision of services.

7.11 As LP22 covers a wide range of different local services and community facilities, members should note that the evidence base will vary from case to case. Each case/use should be assessed on its own merits. For example, fuel filling stations are very different from public houses, and public houses are very different from a public hall community facility.

7.12 A Planning Statement has been submitted in support of the application. It sets out the following the case of why the application should be approved:

# <u>'Alternative arrangements' - Local Plan Policy LP22 supporting text paragraph 6.49</u>

- This application is made on the basis that 'alternative arrangements' are appropriate to establish that there is no realistic prospect of the commercial use being restored.
- The particular circumstances of this unit which include its size and lack of essential services and facilities including separately metered water, electricity and foul sewerage.
- It should be noted that the provision of essential services for the commercial unit would be costly and take time to install. In addition to this, the space implications of providing a washroom, kitchenette and storage would further reduce the floorspace of an already small unit.
- The applicants have taken advice on the potential marketing of the unit. It is likely that any price would be significantly less than other commercial units to reflect the investment needed to provide basic services and facilities. If the unit were marketed at such a low price, then it could be purchased on hope value of alternative use such as for a residential dwelling, with the purchaser having no intention to use it for a commercial use.

# Loss of Community Facilities - Policy LP22 part d)

- Equivalent services were provided elsewhere in the village when the Post Office relocated to the Spar shop approximately 350m to the east of the site.
- The hardware shop ultimately closed due to insufficient market demand, with the owner stating at the time of closure that the shop was not a viable business to continue running as a going concern. Even with the use of the facilities of 30 High Street to maximise the amount of retail floorspace, the unit was not commercially viable in the long term.

# <u>Insufficient Community Support for Continuation - Policy LP22 part</u> <u>e) i)</u>

- No objections from local community and the Parish Council supports the application. Other than through responses to planning applications, it is unclear how applicants should demonstrate a lack of public support for the retention or restoration of services and facilities.
- 7.13 Officers note the arguments put forward by the applicant and will respond to the points made.
- 7.14 Firstly, officers do not consider the proposal complies with Policy LP22 part d). Whilst the site originally operated as a Post Office, it

more recently operated as a hardware shop. The applicant acknowledges this. Therefore, the argument that the post office has been replaced with an equivalent service and that the proposal complies with Policy LP22 part d) is not valid. This is because Officers have to consider the current (most recent) use that is being lost, which is use class E.

- 7.15 So the loss of the local service must therefore be assessed against Policy LP22 part e).
- 7.16 When considering Policy LP22, it is a matter of judgement for Officers on whether part e) i) (insufficient community support for its continuation) or part e) ii) (marketing) is the most appropriate route to determine whether there is no reasonable prospect of that service or facility being retained or restored.
- Local Plan Policy LP22 supporting text paragraph 6.49 outlines 7.17 the following: Assessing the level of community support for a local service or facility is a matter of judgement, but could be informed by information such as evidence of the level of recent usage, as well as the number and nature of comments made on an application by members of the local community. For commercially run facilities such as local shops and pubs, the Council considers that a robust marketing exercise is the most transparent way of demonstrating that such facilities are no longer viable. This should be of sufficient duration to allow the local community time to consider making a bid to run or acquire premises of value through the Community Right to Bid. In seeking to justify the loss of local services or community facilities, applicants will also be required to consider whether existing premises or sites can be adapted to retain a viable community facility or service. Effective marketing will in most cases need to be for a continuous period of 12 months at a value reflecting its permitted use with details kept of any offers received and detailed reasoning for declining them. However, in particular circumstances it may be appropriate for alternative arrangements to establish if there is any realistic prospect of maintaining the service or facility.
- 7.18 To expand on the above, Policy LP22 covers a wide range of different local services and community facilities, members should note that the evidence base will vary from case to case. Each case/use should be assessed on its own merits. For example, commercial units are very different from public houses, and public houses are very different from a public hall community facility. There is a difference between how a service and a facility operates. A lot of community facilities such as a public hall operate with a booking system. Customers would book the facility ahead of time as such places don't allow people to just turn up to use the facilities. In such a case, you would be able to quantify a demand for a facility and establish if there is insufficient community support for its continuation due to the number of bookings over a time period.

- 7.19 The supporting text for LP22 is clear that for 'commercially run facilities such as local shops and pubs, the Council considers that a robust marketing exercise is the most transparent way of demonstrating that such facilities are no longer viable'. Given that the application in question is for a commercial unit (use class E), the most appropriate route to determine whether there is no reasonable prospect of that service or facility being retained or restored would be though effective marketing of the property for its current use which would be Policy LP22 part e) ii).
- 7.20 Officers note the argument the applicant has put forward for 'alternative arrangements' due to the lack of provision of essential services within the unit. However, Officers are not convinced that the argument about how it would be timely, costly and would further reduce the space within the unit would stop it from being an attractive space for a future tenant. As stated in the Planning Statement, it is likely that any price would be significantly less than other commercial units to reflect the investment needed to provide basic services and facilities. The lower price of the unit would also serve a part of the market which are looking for a smaller more affordable option. Officers therefore do not accept the 'alternative arrangements' argument and are of the view that as the proposal has not been marketed effectively, the proposal is contrary to Policy LP22 part e) ii).
- 7.21 The submitted Planning Statement also refers to a couple of recent planning decisions. Officers have reviewed these and do not consider them to be relevant to the assessment of this application. Members should note that every application is assessed on its own merits. Officers have laid out a clear assessment and justification for the recommendation above.
- 7.22 The proposal has failed to demonstrate that the site has been effectively and robustly marketed for its current use without success to demonstrate that there is no reasonable prospect of that service or facility being retained or restored. Subsequently, the application has also failed to demonstrate that the loss of the commercial site will not undermine the settlement's role in provision of services. The proposal is therefore contrary to policy LP22 part e) ii) of the Huntingdonshire Local Plan to 2036.

# Design, Visual Amenity and impact on the surrounding area and Heritage Assets

- 7.23 The application site lies within Warboys Conservation Area.
- 7.24 A Grade II Listed Building 26 High Street is located immediately to the west and a Grade II Listed War Memorial is located to the north-east. There are no other site constraints.

- 7.25 Section 72 of the Planning (LBCA) Act 1990 states that special attention shall be paid to the desirability of preserving or enhancing the character or appearance of a Conservation Area.
- 7.26 Section 66 of the Planning (LBCA) Act 1990 states that in considering whether to grant planning permission for development which affects a listed building or its setting, the local planning authority shall have special regard to the desirability of preserving the building or its setting or any features of special architectural or historic interest which it possesses.
- 7.27 Para. 205 of the NPPF set out that 'When considering the impact of a proposed development on the significance of a designated heritage asset, great weight should be given to the asset's conservation (and the more important the asset, the greater the weight should be). This is irrespective of whether any potential harm amounts to substantial harm, total loss or less than substantial harm to its significance'. Para. 206 states that 'Any harm to, or loss of, the significance of a designated heritage asset (from its alteration or destruction, or from development within its setting), should require clear and convincing justification...'. Para. 208 goes on to state that where a development proposal will lead to less than substantial harm to the significance of a designated heritage asset, this harm should be weighed against the public benefits of the proposal including securing its optimum viable use.
- 7.28 Local Plan Policy LP34 aligns with the statutory provisions and NPPF advice.
- 7.29 Policy LP11 of the Local Plan states that proposals will be supported where it is demonstrated that they positively respond to their context and draw inspiration from the key characteristics of their surroundings, including the natural, historic and built environment.
- 7.30 Policy LP12 of the Local Plan states that proposals will be supported where they contribute positively to the area's character and identity and where they successfully integrate with adjoining buildings, topography and landscape.
- 7.31 The application does not involve any external changes. The Conservation Team has been consulted and raises no objection to the proposal. Officers consider the proposal will preserve or enhance the character and appearance of the Warboys Conservation Area and will not adversely impact the setting of the nearby listed assets. The proposed development is in accordance with Policies LP11, LP12 and LP34 of the adopted Huntingdonshire Local Plan to 2036, Sections 66 and 72 of the Planning (Listed Buildings and Conservation Areas) Act 1990, the Huntingdonshire Design Guide SPD and Sections 12 and 16 of the National Planning Policy Framework.

# **Highway Safety and Parking Provision**

- 7.32 Policy LP16 (Sustainable Travel) aims to promote sustainable travel modes and supports development where it provides safe physical access from the public highway. Policy LP17 (Parking Provision and Vehicle Movement) states a proposal will be supported where it incorporates appropriate space for vehicle movements, facilitates accessibility for service and emergency vehicles and incorporates adequate parking for vehicles and cycles.
- 7.33 The proposed change of use would result in the site operating as one planning unit. The Highway Authority has been consulted and raises no objection. The existing dwelling has off-street car parking. Officers therefore consider the proposal would not have an adverse impact upon highway safety and would have appropriate car parking provision in accordance with Policies LP16 and LP17 of the of the Huntingdonshire Local Plan to 2036.

# **Residential Amenity**

# Amenity of neighbouring properties

- 7.34 Policy LP14 states that a proposal will be supported where a high standard of amenity is maintained for all occupiers of neighbouring land and buildings.
- 7.35 As the proposal is to change the use of the commercial unit to form part of the existing residential property at 30 High Street, the proposal would not have any adverse neighbour amenity impacts in terms of noise. The proposal is therefore considered to accord with Policy LP14 of the Local Plan in respect of its impact upon neighbouring properties.

### Conclusion

- 7.36 The proposal is for a change of use of the former Post Office (use class E) adjoining 30 High Street to form part of existing residential property (use class C3).
- 7.37 Policy LP22 states that a proposal that includes a loss of a local service or community facility needs to demonstrates that there is no reasonable prospect of that service or facility being retained or restored through effective and robust marketing for its current use without success. The application has failed to demonstrate this.
- 7.38 Having regard to all relevant material considerations, it is concluded that the proposal would not accord with local and national planning policy. Therefore, it is recommended that planning permission be refused.

# 8. **RECOMMENDATION – REFUSE for the following reason:**

1. The proposal has failed to demonstrate that the site has been effectively and robustly marketed for its current use without success to demonstrate that there is no reasonable prospect of that service or facility being retained or restored. Subsequently, the application has also failed to demonstrate that the loss of the commercial site will not undermine the settlement's role in provision of services. The proposal is therefore contrary to policy LP22 part e) ii) of the Huntingdonshire Local Plan to 2036.

If you would like a translation of this document, a large text version or an audio version, please contact us on 01480 388424 and we will try to accommodate your needs

# **CONTACT OFFICER:**

Enquiries about this report to **Lewis Tomlinson Senior Development**Management Officer – <a href="mailto:lewis.tomlinson@huntingdonshire.gov.uk">lewis.tomlinson@huntingdonshire.gov.uk</a>

**Application Number:** 23/01927/FUL -Case Officer: Lewis Tomlinson

• Location:. 30, High Street - Change of use of the former Post Office adjoining 30 High Street to form part of existing residential property.

Observations of warboys Parish Council
Please \rightarrow box as appropriate
Recommend <b>approval</b> because There have been no resident objections and the building appearance remains unchanged.
Recommend <b>refusal</b> because
No observations either in favour or against the proposal

Mrs J Drummond, Clerk to Warboys Parish Council

Date: 18<sup>th</sup> August 2023

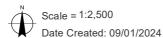
Failure to return this form within the timeline indicated will be taken as an indication that the town or parish council do not express any opinion either for or against the application.

Please send responses to e-mail address below:

 $\underline{Development control@hunting donshire.gov.uk}$ 

(Development Management)

# **Development Management Committee**

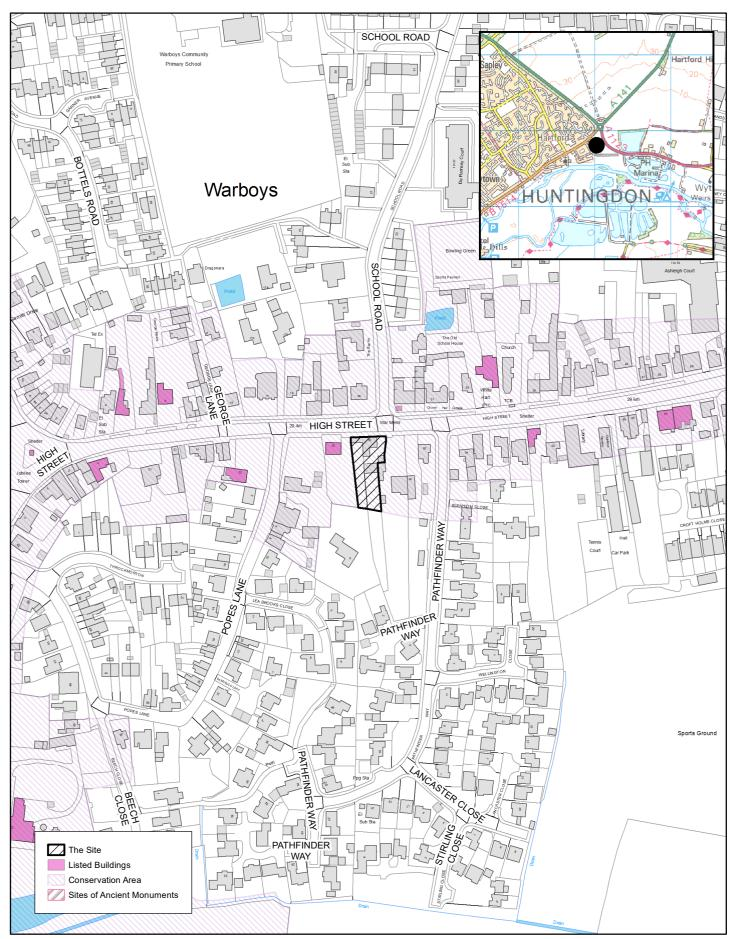


Application Ref: 23/01927/FUL

Parish: Warboys



© Crown copyright and database rights 202 Ordnance Survey HDC 10002232

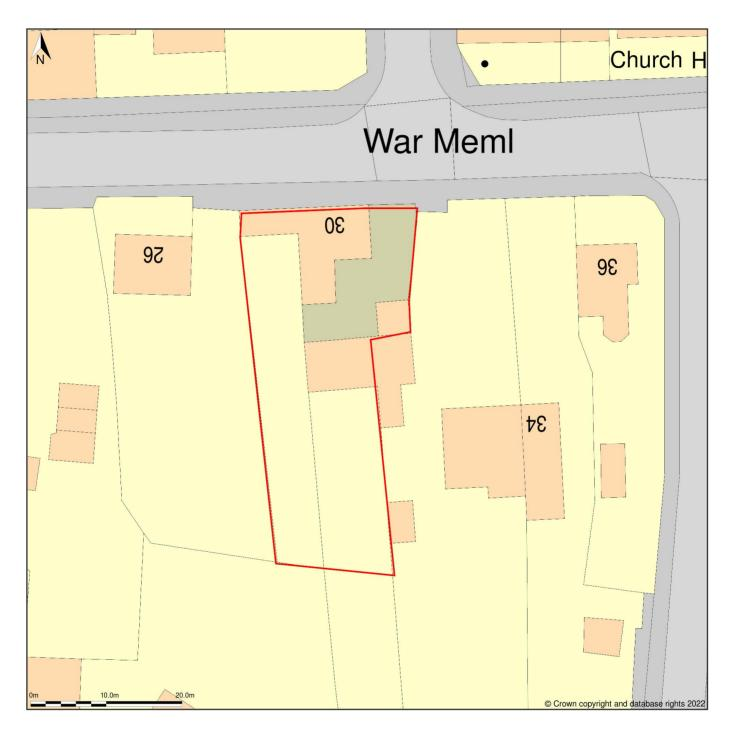


# M.R. ENGLAND 39 High Street Warboys Cambs PE28 2TA





# 30, High Street, Warboys, Cambridgeshire, PE28 2RH

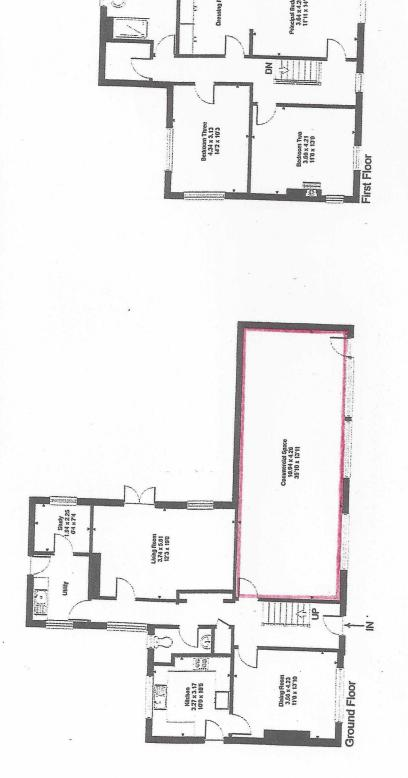


Block Plan shows area bounded by: 530546.13, 280027.97 530636.13, 280117.97 (at a scale of 1:500), OSGridRef: TL30598007. The representation of a road, track or path is no evidence of a right of way. The representation of features as lines is no evidence of a property boundary.

Produced on 20th Apr 2022 from the Ordnance Survey National Geographic Database and incorporating surveyed revision available at this date. Reproduction in whole or part is prohibited without the prior permission of Ordnance Survey. © Crown copyright 2022. Supplied by https://www.buyaplan.co.uk digital mapping a licensed Ordnance Survey partner (100053143). Unique plan reference: #00725832-BC4811

Ordnance Survey and the OS Symbol are registered trademarks of Ordnance Survey, the national mapping agency of Great Britain. Buy A Plan logo, pdf design and the www.buyaplan.co.uk website are Copyright © Pass Inc Ltd 2022

FLOOR PLAN SO HIGH ST. WAKBOYS
CHANGE OF USE MACKED IN RED



Scale Liliilibili

6.5mm to Im